A Toxic Legacy: Second World War Shipwrecks in the Pacific

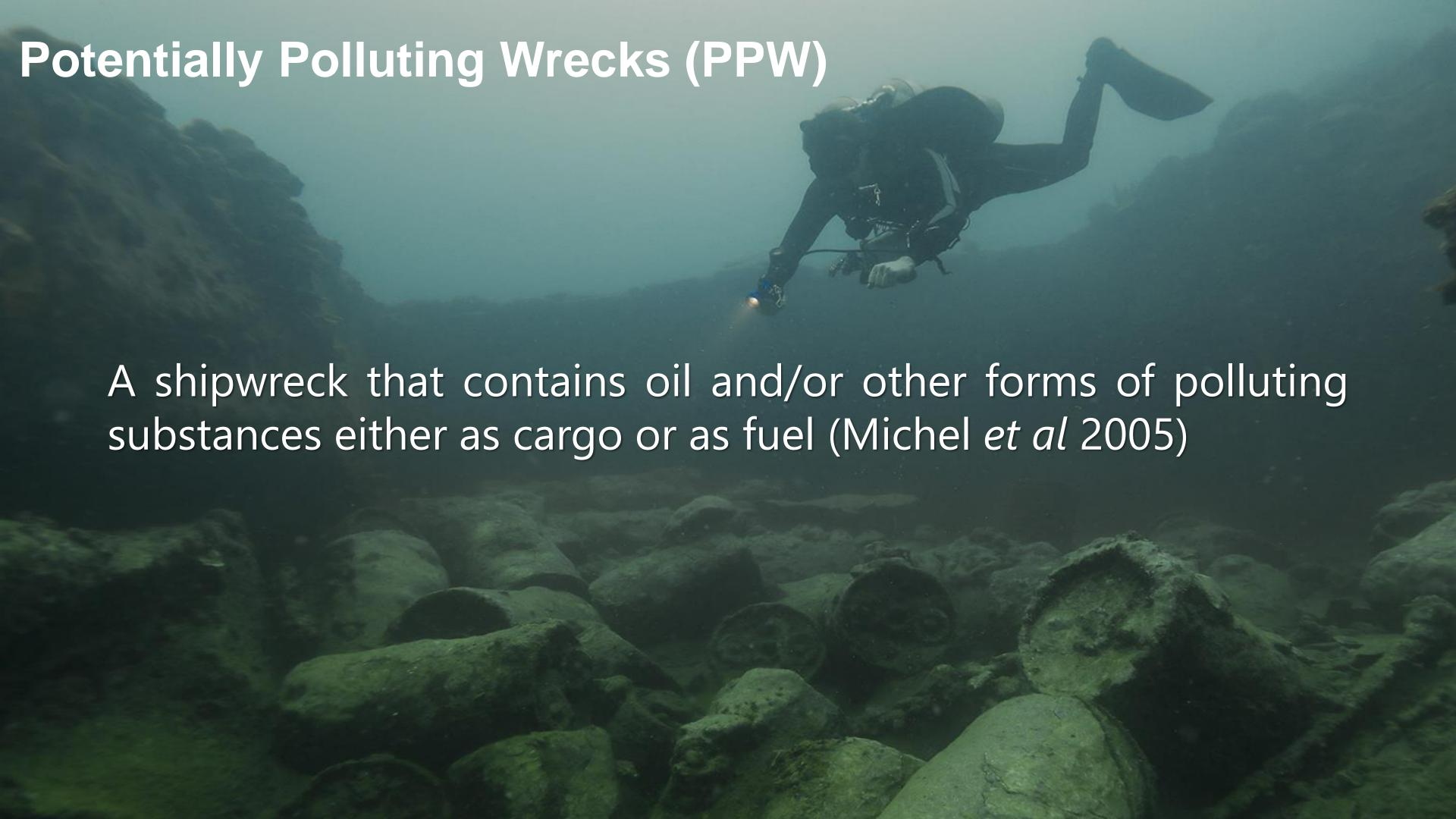
Dr. Matthew Carter

Research Director at the Major Projects Foundation.











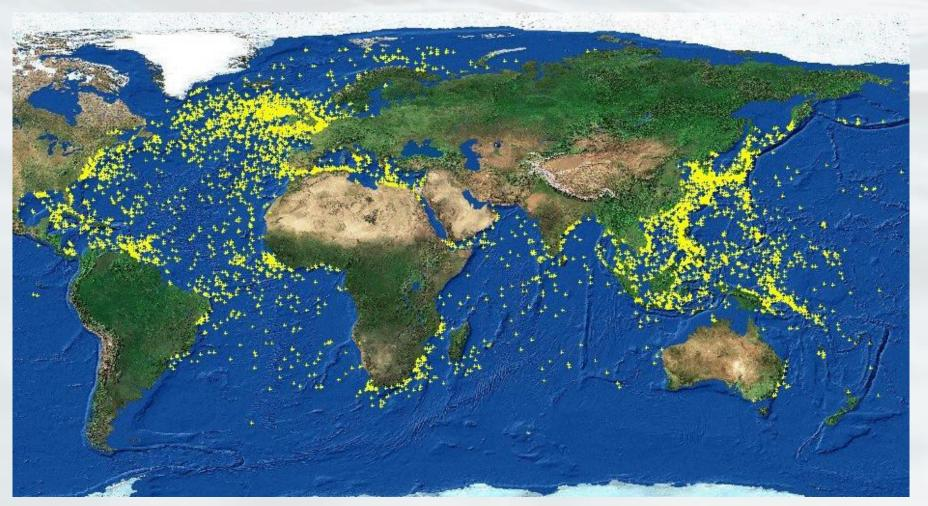
Who am I?

- Maritime archaeologist, commercial and technical diver.
- New Zealand Representative on the ICOMOS International Committee on Underwater Cultural Heritage (ICUCH), Vice-President of the Australasian Institute for Maritime Archaeology (AIMA).
- Honorary Associate at La Trobe University, Melbourne, Australia.
- Research Director at the Major Projects Foundation (MPF).



Major Projects Foundation

- > How many wrecks?
 - > 8,569 potentially polluting wrecks (Michel et al 2005)



Map from Monfils 2005 showing the global distribution of potentially polluting wrecks

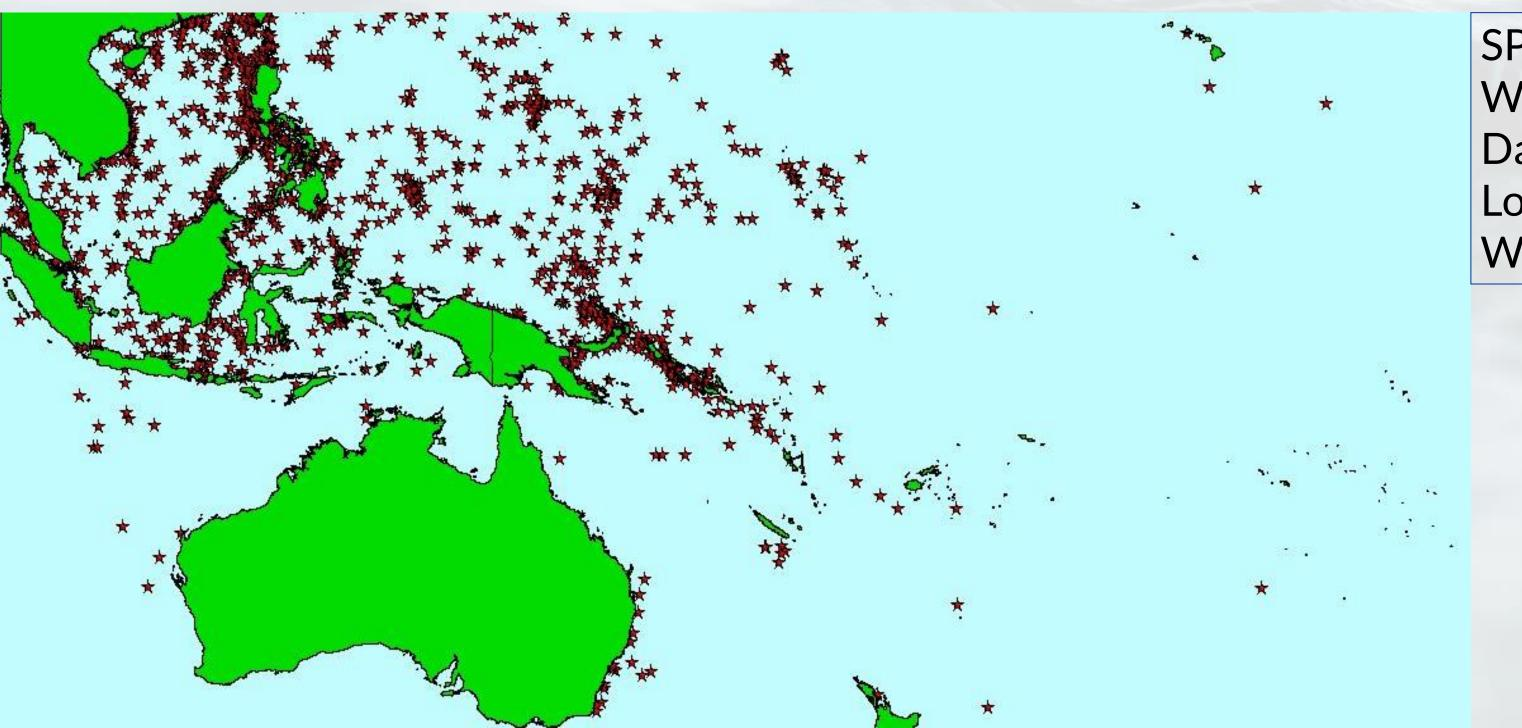


> The Pacific War






- > The Pacific War
 - Approximately 3854 potentially polluting shipwrecks



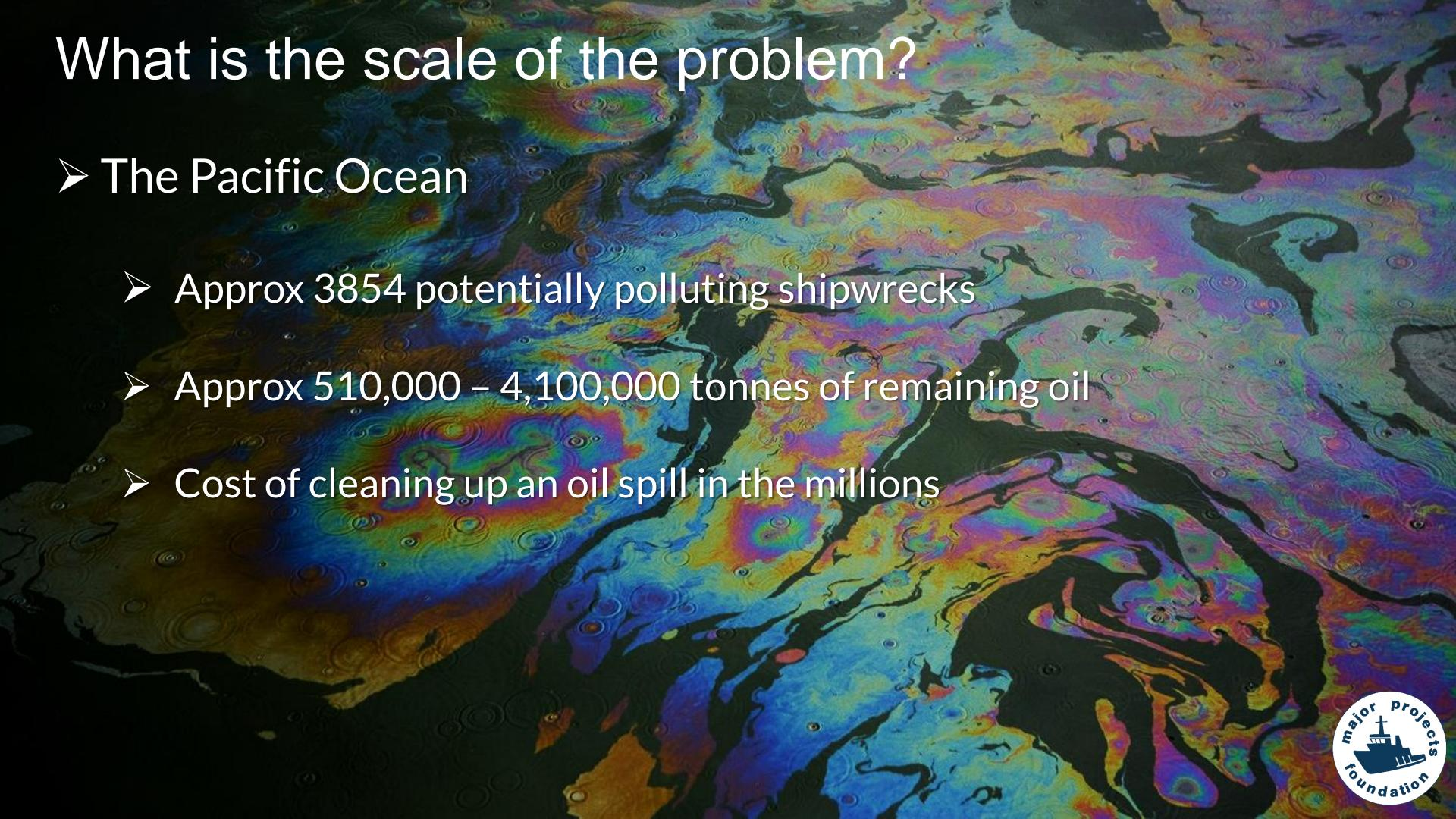
SPREP
WWII Shipwrecks GIS
Database
Location of ALL
Wrecks



- ➤ The Pacific Ocean how much oil?
 - Low estimate = 510,000 tonnes
 - High estimate = 4.1 million tonnes
 - Solomon Trader = 80-300 tonnes?









A clear and present danger?


- > The Pacific Ocean
 - WWII wrecks



A clear and present danger?

- > The Pacific Ocean
 - 'Peak leak'






A clear and present danger?

- ➤ USS *Mississinewa* (1943-1944)
 - In 2001 leaked between 65 and 90 tonnes
 - US Navy removed a further 5600 tonnes







Photos from US Navy 2004, showing 1) sinking of the USS *Mississinewa*, 2) oil leaking from the wreck, 3) removal of the oil

What are the potential impacts?

Environmental

- Significant effects in the short & long term
- Biodiversity hotspots threatened

Social

- Significant and immediate
- Government response required

Cultural

- Significant and immediate
- Shock and anger for Island societies
- Fishing and swimming bans

Economic

- Reputational damage
- Loss of food resources

Habitat	Recovery Time		
Planktonic communities	Days-weeks		
Rocky Shores	2-5 years		
Tidal Flats	5-10 years		
Coral Reefs	10-50 years		
Mangroves	25-80 years		
Deep sea corals	10-100 years		

Table from Hook 2019, Beyond Thresholds



Photo courtesy of TMC Marine





What is being done?

- > A collaborative approach
- Secretariat of the Pacific Regional Environment Programme (SPREP)
- PPWs a 'significant potential environmental threat' (SPREP 1999-2019)
- Tripartite Memorandum of Understanding (MOU) -Major Projects Foundation, SPREP and the University of Newcastle









How can we reduce the risk of PPWs?

- **Prioritise:** Identification of high risk wrecks: Category 1 PPW
 - > Historical archival material, dive reports

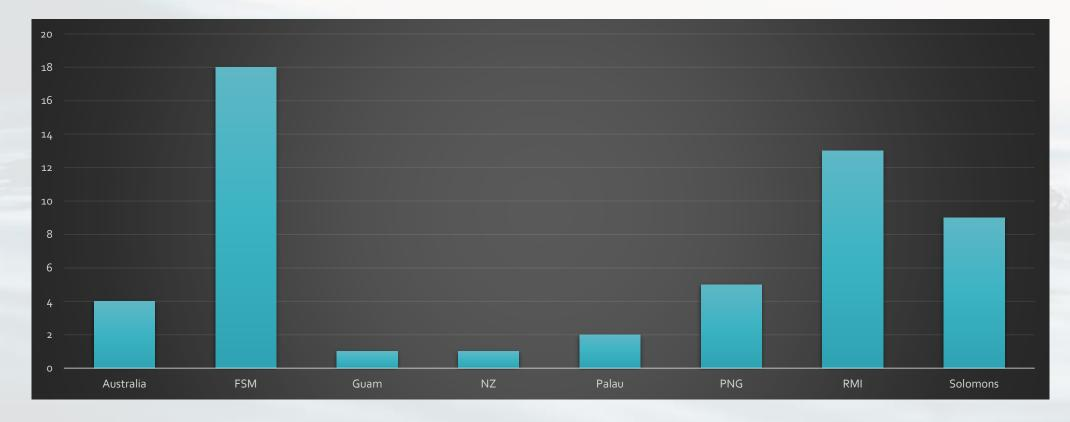
- Evaluate: Likelihood of exposure and severity of impact
 - > Environmental Desk Based Assessments
 - > Baseline condition assessment
 - On-site environmental survey

Manage: do nothing, monitoring, removal of oil



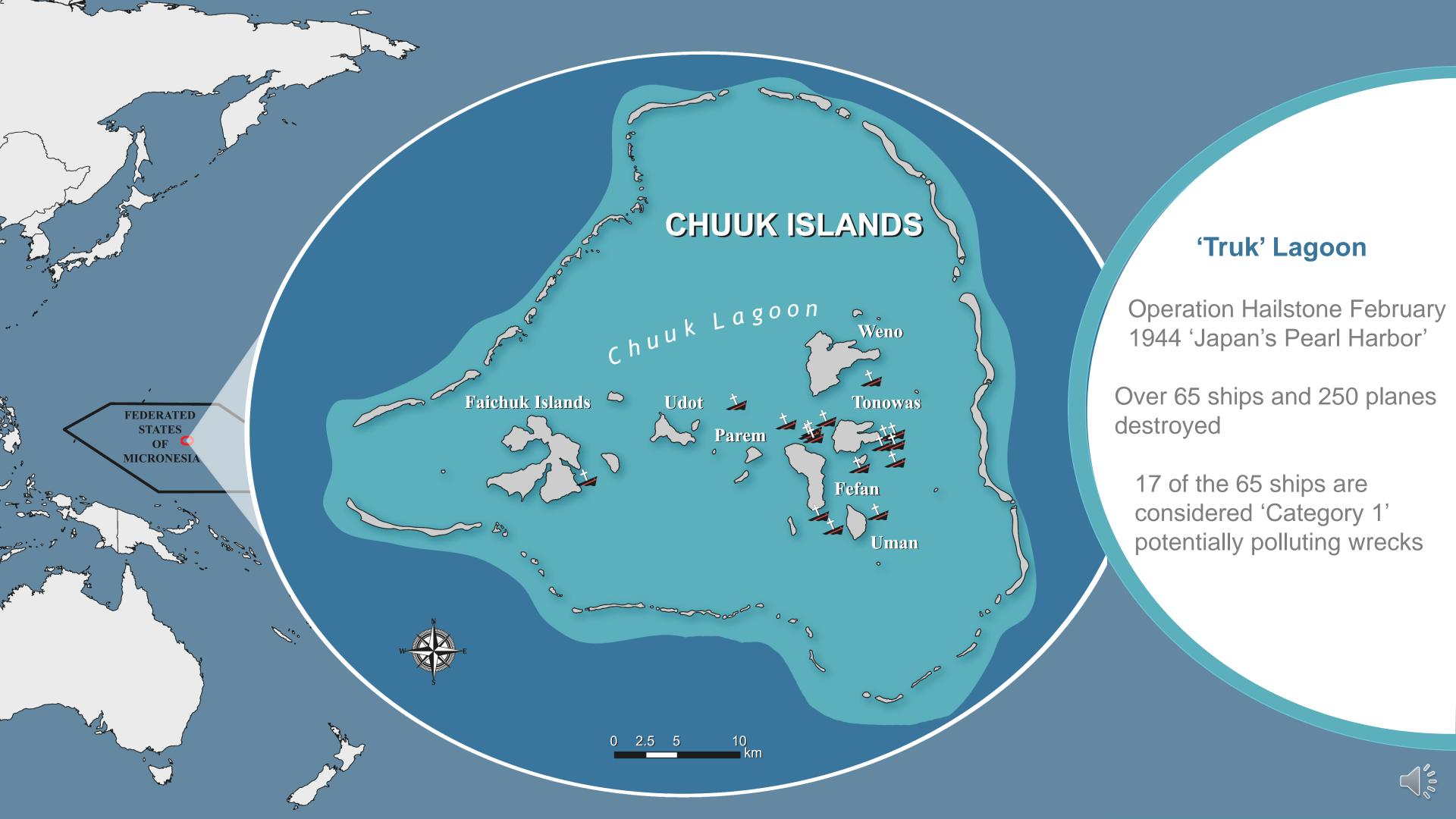
How can we reduce the risk of PPWs?

- Phase 1: desk based research....
 - Refining the database
 - 55 'priority 1' shipwrecks



- > Environmental risk assessments (Goodsir 2019)
 - Standardised approach 'best practice'
- Disaster Risk Reduction (DRR) Strategy
 - Real-world applications















Chuuk Lagoon, FSM

- > Tourism largest source of foreign income
- > Heavy reliance on locally caught fish for diet



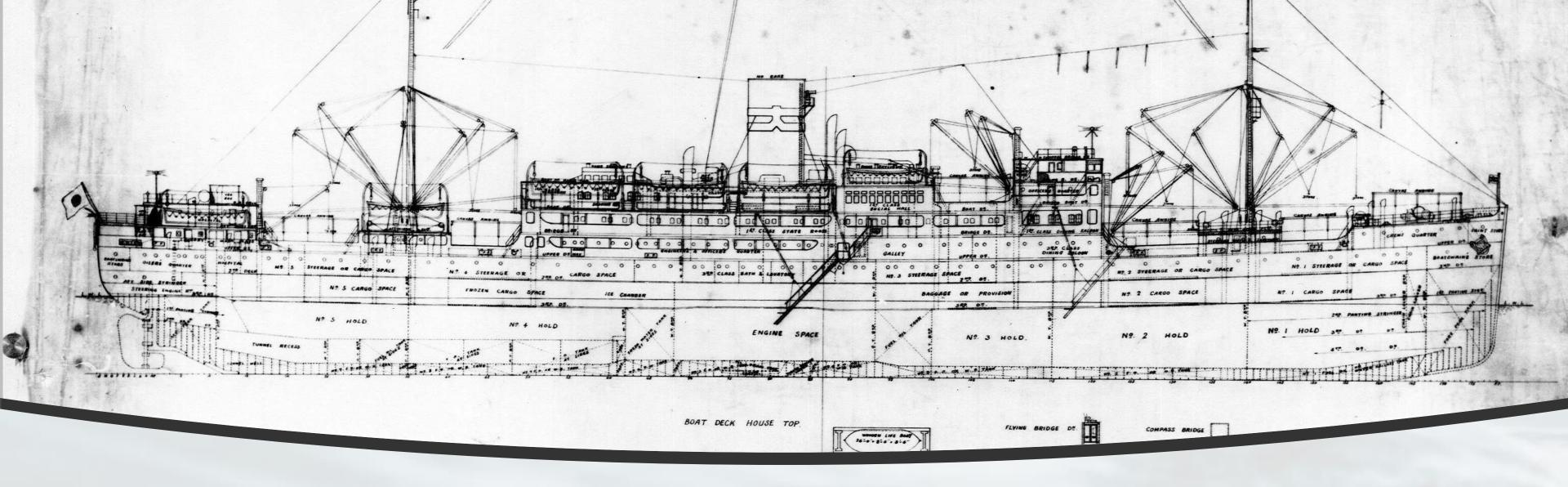


The oil, chemicals and unexploded ordnance still on board many of these wrecks pose a grave and imminent danger to the people, marine and coastal environments, tourism and fisheries of the region.

Anthony Talouli

Marine Pollution Manager, The Secretariat of the Pacific Regional Environment Programme (SPREP)





Rio de Janeiro Maru

Dimensions 461/162/26 feet.

Gross tonnage 9,626 tons

Launched 19 November 1929. Built by Mitsubishi Zosensho in Nagasaki for Osaka Shosen Kaisha (O.S.K. Line). Constructed as an eight-deck passenger liner. Requisitioned by the Japanese Navy in 1940 and converted into a submarine depot ship (sub-tender). Sunk 17th February 1944 by U.S. aircraft scoring 1 – 2 hits with 1,000-lb bombs.

Likelihood of Oil Release Assessment

Assessment criteria from Goodsir et al. 2019, 'A standardised approach to the environmental risk assessment of potentially polluting wrecks', *Marine Pollution Bulletin*, vol. 142,

Risk assessment criteria	Specifics of wrecks	Low (Score of 1)	Medium (Score of 2)	High (Score of 3)	Weighting of criteria	Score
Vessel depth (metres)	12 - 35 m			3	2	6
History of leaks	Yes			3	3	9
Integrity of wreck	Intact			3	2	6
Age of vessel at time of sinking	15		2		1	2
Length of time vessel has been submerged	76		2		2	4
Method of storage	Tanks	1			2	2
Type of incident causing sinking	AB		2		1	2
Seabed type	Stable	1			2	2
Total Score						33

Total Score <22 Low risk of oil release</p> 22-32 Medium risk of oil release >32 High risk of oil release.





NACH

FSM Office of National Archives, Culture and Historic Preservation



DECCEM

Department of Environment, Climate Change and Emergency Management.



Chuuk HPO

Chuuk Historic Preservation Office



1. Baseline Survey

The project team will actively work alongside and train representatives from the FSM agencies to undertake a baseline survey of the 17 potentiallyy polluting wrecks

2. Management Plans

Each wreck will have a report compiled assessing both the challenges to its preservation and the threat that it poses to the surrounding ecosystem.


3. Risk Strategy

The project team and FSM agencies will review existing oil spill response plans and create action plans tailored specifically to the various wrecks

4. Remediation Plan

This plan will assess possible options for removing the oil from the wrecks, including estimated costs and timelines, and make recommendations for the best option.

A collaborative approach



Micronesia

Japanese Fleet in Chuuk Lagoon

17 potentially polluting wrecks. Collaborative project between the Major Projects Foundation, The Secretariat of the Pacific Regional Environment Programme (SPREP), The Ocean Foundation, FSM Office of National Archives, Culture and Historic Preservation (NACH), the Department of Environment, Climate Change and Emergency Management, and the Chuuk Historic Preservation Office



Marshall Islands
Atomic Fleet in Bikini Atoll

12 potentially polluting wrecks identified.. Collaborative project between the Major Projects Foundation, The Secretariat of the Pacific Regional Environment Programme (SPREP), The Ocean Foundation, RMI Historic Preservation Office and the Kili Bikini Ejit (KBE) Local Council.



Solomon Islands
WWII Wrecks 'Iron Bottom Sound'

10 potentially polluting wrecks identified.. Collaborative project between the Major Projects Foundation, The Secretariat of the Pacific Regional Environment Programme (SPREP), The Ocean Foundation, Solomon Islands Ministry of Fisheries and Marine Resources and Ministry of Environment

The time is now!

- Small Island Developing States (SID)
- UN Sustainable Development Goals SDG 14.1 "By 2025, prevent and significantly reduce marine pollution of all kinds"
- 2020 International Union for the Conservation of Nature (IUCN) Motion 30 "International cooperation on marine pollution from sunken vessels"
- UN Decade of Ocean Science for Sustainable Development (2021-2030) "Challenge 1 Understand and map land and sea-based sources of pollutants and contaminants and their potential impacts on human health and ocean ecosystems, and develop solution to remove of mitigate them.

Potentially polluting wrecks in the Pacific

Polluting wrecks will have a negative impact on the environments, people and economy of the Pacific.

> This problem is solvable using available technology and methods.

We need your support!



Thank you

All of the amazing Major Projects Foundation Volunteers!

Our generous and hugely appreciated sponsors!!

Steve Trewavas (photographs and dive support)

Kosi Latu, Tony Talouli and Vicki Hall (SPREP)

Professor Alan Broadfoot, Justine Ulph, Dr Sascha Fuller (UON)

Forthcoming paper:

Carter, M. et al. (in press) 'Ticking Ecological Time Bombs: Risk Characterisation and Management of Oil Polluting World War II Shipwrecks in the Pacific Ocean'. *Marine Pollution Bulletin*

e-mail: matt.carter@majorprojects.org.au







